CAUTION: TRACINGS ARE NOT TO SCALE, FOR VISUAL APPRECIATION ONLY.

Folio 02	NM 068/23 PREVIOUS UPDATE 212/22			NC / NE 31 MAY 2020	Chart No. 2068
		•	•		,
	\$ 0.00 miles			-	,
				2	
2°45'				194	
	A. Delining			13 P. 124	
				18 ₈ .	
					-
	All Highlist Company of the Company				
	in the state of th				
	AAA-AI-AIAAA	40'			

Folio 02	NM 068/23 PREVIOUS UPDATE 212/22	T.	NC / NE 31 DEC 2019	Chart No. 2080
		1		•
	Q			
22°45′		14		1
	188			
	069	45		

Folio 02	NM 068/23 PREVIOUS UPDATE 212/22	TO STATE OF THE PARTY OF THE PA	NC / NE 31 AUG 2018	2070 (1117 7050)
				,
				<u>2</u>
22°45′	•			
				-
				133 More
				207

Folio NM 068/23 NC / NE **Chart No. PREVIOUS UPDATE** 2106 02 15 DEC 2018 213/22 124 22°44′ 069° 44′ Caution: Some computer printers might distort the tracings. Users are advised to check and if necessary, adjust settings on their printers.

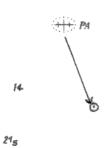
02

NM 069/23

PREVIOUS UPDATE 174/22



NC / NE 15 APR 2018 Chart No. 21



22°00'

62

070° 00'

02

NM 069/23

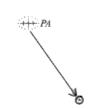
PREVIOUS UPDATE
162/22



NC / NE 31 JUL 2019 Chart No. 291

22

22



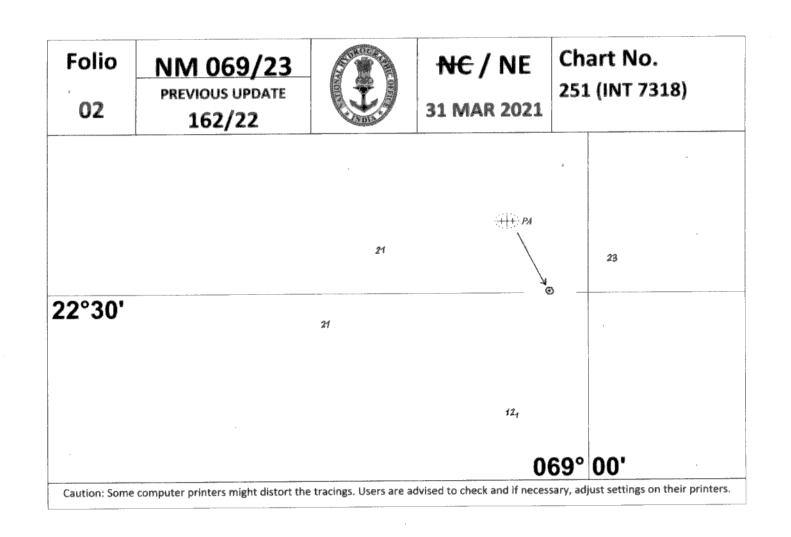
27

31

22°00'


068° 00'

Folio NC / NE Chart No. NM 069/23 **PREVIOUS UPDATE** 271 02 31 OCT 2021 162/22 21 76 22°30′ 069° 00′ Caution: Some computer printers might distort the tracings. Users are advised to check and if necessary, adjust settings on their printers.



Folio NC / NE Chart No. NM 069/23 203 (INT 7319) 02 31 OCT 2021 **PREVIOUS UPDATE** 212/22 22°30' 21 069° 00' Caution: Some computer printers might distort the tracings. Users are advised to check and if necessary, adjust settings on their printers. Folio NM 069/23 NE / NE Chart No. 202 02 30 JUN 2020 PREVIOUS UPDATE 162/22 39 10g 22°30′

068° 45′



NM 069/23

02

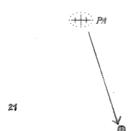
PREVIOUS UPDATE 162/22



NC / NE 30 NOV 2013

Chart No. 2031 (INT 7326)

...



5

31

22°30′

069° 00′

02

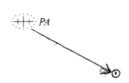
NM 070/23

PREVIOUS UPDATE 069/23



NC / NE 15 APR 2018

Chart No.



23

22°00'

63

070° 00'

02

NM 070/23

PREVIOUS UPDATE 069/23



31 OCT 2021

NC / NE Chart No. 203 (INT 7319)

103

22°45′

070° 00′

Folio NC / NE Chart No. NM 070/23 2080 **PREVIOUS UPDATE** 02 31 DEC 2019 068/23 136 22°45′ 070° 05′ Caution: Some computer printers might distort the tracings. Users are advised to check and if necessary, adjust settings on their printers.

Folio NC / NE NM 070/23 Chart No. 2018 (INT 7321) 02 31 OCT 2016 **PREVIOUS UPDATE** 178/18 22°45' 104 117 070° 06'

NM 071/23

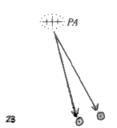
070/23

02 PREVIOUS UPDATE



NC / NE 15 APR 2018

Chart No.



31

22°00'

070° 00'

Folio NC / NE NM 071/23 Chart No. 203 (INT 7319) 02 31 OCT 2021 **PREVIOUS UPDATE** 070/23 +++ PA 32 21 22°30' 069° 00' Caution: Some computer printers might distort the tracings. Users are advised to check and if necessary, adjust settings on their printers.

Folio NC / NE NM 071/23 Chart No. 2068 02 31 MAY 2020 **PREVIOUS UPDATE** 069/23 22°30' 069° 25' Caution: Some computer printers might distort the tracings. Users are advised to check and if necessary, adjust settings on their printers.

03

NM 072/23

PREVIOUS UPDATE 210/22



NC / NE 31 JUL 2019

Chart No. 22 (INT 752)

20

76

PA

807

10°00′

076° 0

05

NM 072/23

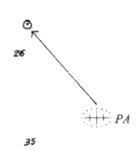
PREVIOUS UPDATE 063/23



NC / NE 31 JUL 2019

Chart No. 32 (INT 754)

225



61

08°00'

078° 00'

NM 072/23

04

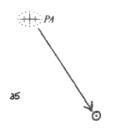
PREVIOUS UPDATE
NC 15 JUL 2022



NC / NE 15 JUL 2022

Chart No. 295 (INT 7024)

26



42

10°00'

076° 00'

NM 072/23

04

PREVIOUS UPDATE 191/22



NC / NE 15 MAR 2021 Chart No. 259 (INT 7356)

2,



10°30′

35

076° 00′

NM 072/23

04

PREVIOUS UPDATE 191/22



NC / NE 15 JUN 2018

Chart No. 220

21

PA

24

10°30′

075° 45′

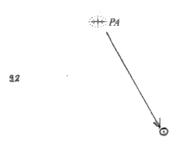
NM 073/23

PREVIOUS UPDATE 072/23



NE / NE 31 JUL 2019

Chart No. 22 (INT 752)



62

16°00′

072° 00′

Folio NM 073/23 NC / NE Chart No. 293 (INT 7022) 03 31 JAN 2021 **PREVIOUS UPDATE** 031/23 17°00′ 073° 00′ Caution: Some computer printers might distort the tracings. Users are advised to check and if necessary, adjust settings on their printers.

Folio NC / NE NM 073/23 Chart No. 256 (INT 7340) 03 15 NOV 2019 **PREVIOUS UPDATE** 031/23 16°30′ 77 073° 00′ Caution: Some computer printers might distort the tracings. Users are advised to check and if necessary, adjust settings on their printers.

03

NM 073/23

PREVIOUS UPDATE 045/23



NC / NE 30 JUN 2019

Chart No. 213

70 PA

16°15′

073° 00′